





TAC Charts

Product	Image	Description	Price	Purchase	hf:categories
TAC Chart 1/2		<p>For use in terminal areas, these charts provide airspace, air-routes, prohibited, restricted and danger areas, navigation aids and radio frequencies. They are designed to display aeronautical information at a larger scale for easier use in congested areas. Scale varies for each chart. Additional Postage Charge will be added at Checkout.</p>	\$13.50	<div>TAC Chart 1/2</div> <div>quantity</div> <div><div>-</div><div>1</div><div>+</div></div> <div>Add to cart</div>	<div>tac-charts maps-and-charts pilot-supplies-and-study-document-packages</div>

Product	Image	Description	Price	Purchase	hf:categories
TAC Chart 3/4		For use in terminal areas, these charts provide airspace, air-routes, prohibited, restricted and danger areas, navigation aids and radio frequencies. They are designed to display aeronautical information at a larger scale for easier use in congested areas. Scale varies for each chart. Additional Postage Charge will be added at Checkout.	\$13.50	TAC Chart 3/4 quantity <input type="text" value="1"/> <input type="button" value="-"/> <input type="button" value="+"/> Add to cart	tac-charts maps-and-charts pilot-supplies-and-study-document-packages

Product	Image	Description	Price	Purchase	hf:categories
TAC Chart 5/6		<p>For use in terminal areas, these charts provide airspace, air-routes, prohibited, restricted and danger areas, navigation aids and radio frequencies. They are designed to display aeronautical information at a larger scale for easier use in congested areas. Scale varies for each chart. Additional Postage Charge will be added at Checkout.</p>	\$13.50	<div>TAC Chart 5/6</div> <div>quantity</div> <div><div>-</div><div>1</div><div>+</div></div> <div>Add to cart</div>	tac-charts maps-and-charts pilot-supplies-and-study-document-packages

Product	Image	Description	Price	Purchase	hf:categories
TAC Chart 7/8		<p>For use in terminal areas, these charts provide airspace, air-routes, prohibited, restricted and danger areas, navigation aids and radio frequencies. They are designed to display aeronautical information at a larger scale for easier use in congested areas. Scale varies for each chart. Additional Postage Charge will be added at Checkout.</p>	\$13.50	<p>TAC Chart 7/8</p> <p>quantity <input type="text" value="1"/></p> <p><input type="button" value="-"/> <input type="button" value="+"/></p> <p>Add to cart</p>	<p>tac-charts maps-and-charts pilot-supplies-and-study-document-packages</p>